

## Session 2B: Continuous, Connected, and Joyful: Exploring Bicycle Highways in the Bay Area

11<sup>th</sup> Annual Silicon Valley Bike Summit Aug 12 & 13, 2021

# Continuous, Connected, and Joyful Exploring Bike Highways in the Bay Area

Silicon Valley Bike Summit 2021 | August 12, 2021









## **SPEAKERS**

MAURICIO HERNANDEZ

Senior Planning Associate
Alta Planning + Design

**ELLIOT GOODRICH** 

Associate Transportation Planner

Caltrans Bay Area

LAUREN LEDBETTER

Senior Transportation Planner

VTA

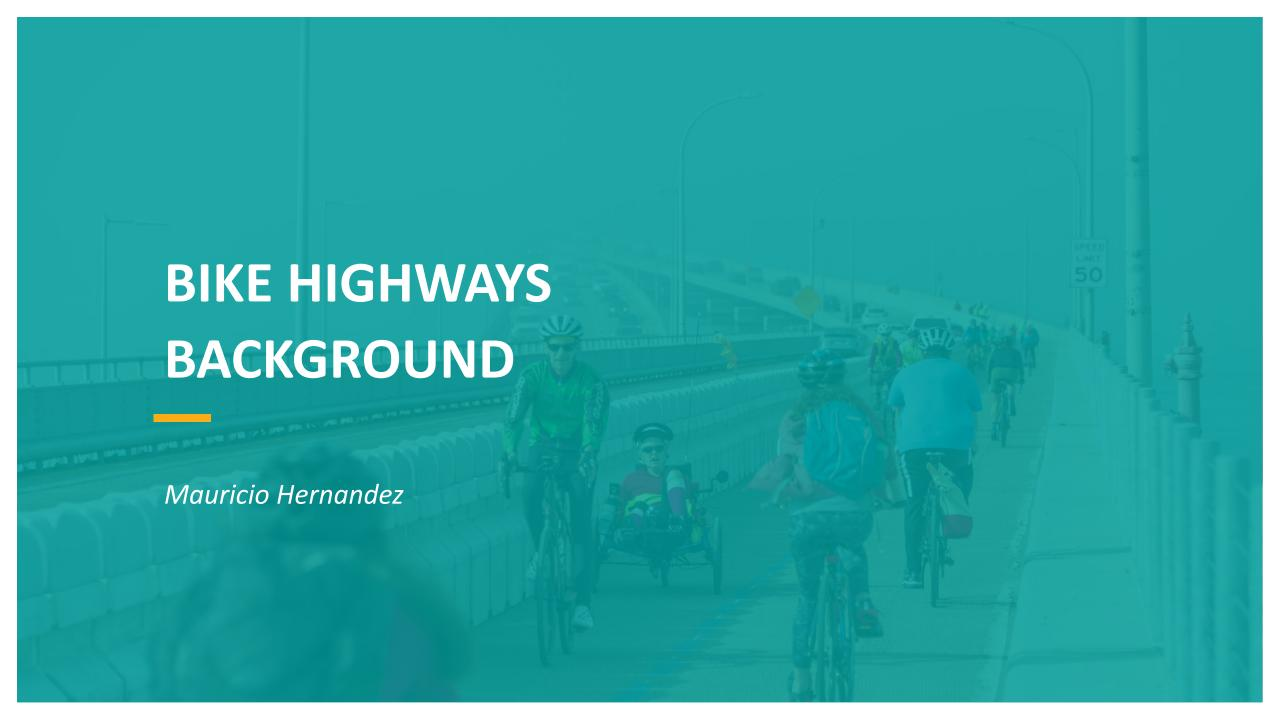
JACQUELINE FRANCO
Co-founder and Owner

META LLC









## What are Bike Highways?\*

- High-quality, uninterrupted, and longdistance bikeways
- Support higher speed travel
- Support large volumes of people bicycling
- Connect regional destinations



Bike Highway in Denmark. Photo: Maurits Lopez Cardozo







### **Intended Users**

- Bicycle Commuters
- Recreational riders
- Powered micromobility
- E-bikes



Bike Highway in the Netherlands. Photo: Maurits Lopez Cardozo









## **Design Principles**

- Higher speed
- Dedicated
- Low Effort
- Direct

















## **Design Elements**

- Alignment
- Intersections
- Materials and Amenities

Photos: Alta Planning + Design; Maurits Lopez Cardozo; Sergio Ruiz









## Alignment

- Levels of Separation
- Design Speeds
- Width
- Slope
- Vehicles Permitted



Photo: Alta Planning + Design

### **Intersections**

- Access Points and Connections to Local Bikeways
- Intersection/CrossingTreatments
- Green Wave Signal Phasing











Photo: Alta Planning + Design; Maurits Lopez Cardozo







## Materials and Amenities

- Surface Materials
- Branding/Wayfinding
- Lighting
- Support Facilities





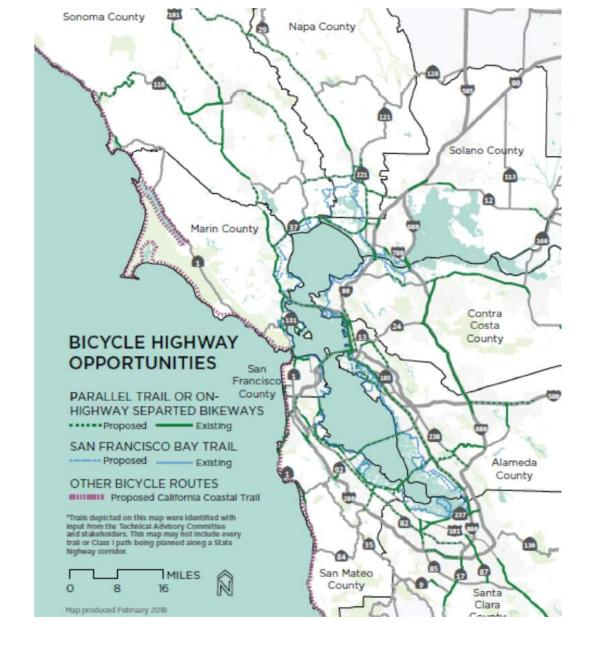


Photos: Alta Planning + Design Maurits Lopez Cardozo



## Bike Highways are a Priority For Caltrans (and California!)

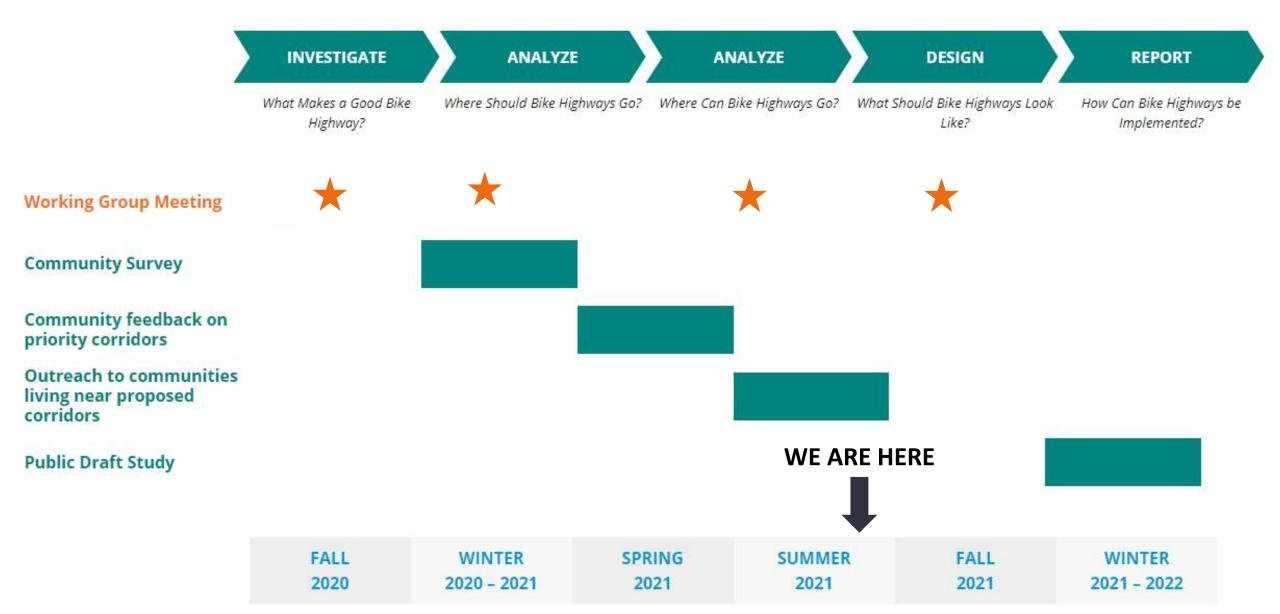
- Toward an Active California (2017)
- District 4 Bike Plan (2018)
- Demonstrated political appetite in
   2021

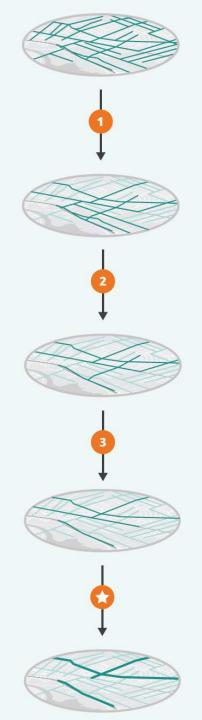






## **Bike Highway Study Timeline**





## **Corridor Selection Methodology**

- Who are we serving?

  SUITABILITY ANALYSIS
- Where should bike highways go?

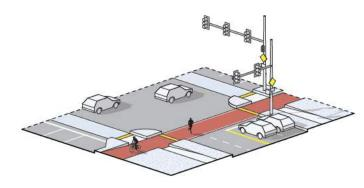
  GEOGRAPHIC BALACING
- Where can bike highways go?

  FEASIBILITY ANALYSIS

Which roadways have the highest score?

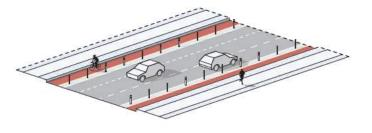
### **Concept Development**

- Candidate corridor typologies
- Network connection concepts
- Visual Simulations
- Cost estimates



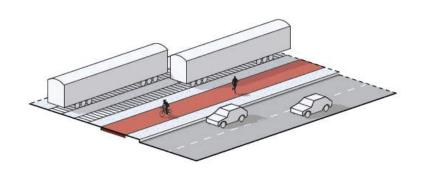
#### PROTECTED INTERSECTION

Protected intersections with signal timing support safe and efficient roadway crossing.



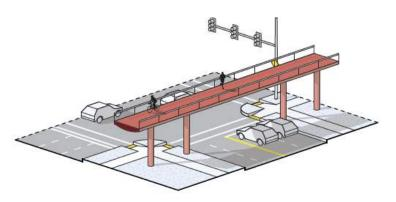
#### **CYCLE TRACKS**

Cycle tracks are on-street options that provide separation from traffic. These may be considered as two-way (one side) or one-way (both-sides) facilities.



#### **OFF-STREET**

As space allows, the simplest and safest option is an off-street trail.



#### **OVERCROSSING**

Overcrossings provide a safe and iconic road or rail crossing.





## **Next Steps**

- Finalize list of candidate corridors for further concept development
- Community feedback on candidate corridors
- Develop design concepts for candidate corridors













## CENTRAL BIKEWAY Study

**Exploring Bicycle Superhighways in the Bay Area** 

**Silicon Valley Bike Summit 2021** 

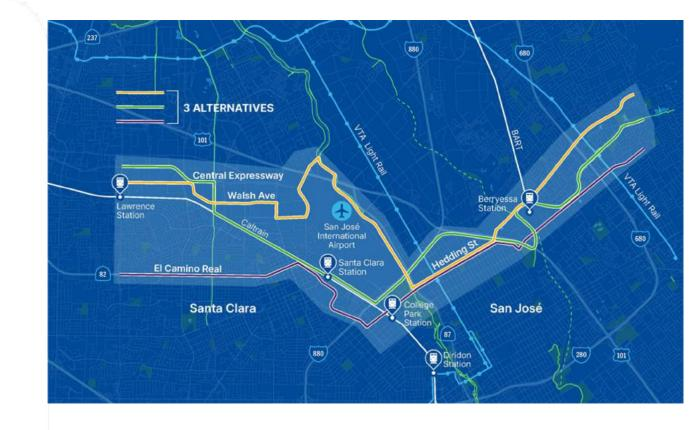
Lauren Ledbetter & Jacqueline Franco



Solutions that move you

## How the Central Bikeway Study Came to Be

- Countywide Bicycle Plan (2018) introduced "bicycle superhighways"
- High quality, low-stress uninterrupted, long-distance bikeways separated from motor vehicles that traverse across the county on-street or on trails
- Central Bikeway connects transit and trails east-west; provides opportunities for low income and minority communities
- Addresses major Airport barrier





## Central Bikeway Milestones To Date

DEC 2020 - MAR 2021

#### COLLABORATE / EVALUATE 🖵

- Corridor Concepts
- Community Preferences on
   3 Bikeway Alternatives
- Alternatives Analysis

SEPT 2021-JAN 2022

#### FINALIZE 💭

- Implementation Strategy
- · Draft and Final Plan

SEPT 2020 - NOV 2020

#### LISTEN / FRAME

- Bikeway Vision
- Community Needs
- Inventory Corridors

APR 2021 - AUG 2021

WE ARE


HERE

#### REFINE / DESIGN 💭

- Preferred Alternative
- Community Feedback on
- Conceptual Basis of Design Plans



## How did we develop Central Bikeway alternatives?



**Corridors**A bunch of segments

Alignments
Cohesive and continuous 8-mile
bike superhighway routes

Alternatives
3 Alignments that respond to the project goals, stakeholder input, and public feedback



## Three Alternatives + Three Areas

TRAILTRACKWAY WALSH WIZARD

**SHORTLINER** 





## **Evaluation Criteria**

#### GOAL

	New Users
EQUITY	Women/Non-Binary & POC
	Equity Analysis
PROJECT COMPATIBILITY	Available ROW
	Traffic Impacts
	Parking Analysis
	Transit Impacts
	Aligns with Planning Efforts
COMMUNITY-	Community-Identified Destinations
DESIRED PROJECT	Community-Identified Segments
SUSTAINABLE MOBILITY	Time/Length
	Modal Friction
	User Demand
	Potential VMT Reduction

#### GOAL


	Transit Access	
9	ACCESS	Level of Traffic Stress (LTS) Analysis
	Access to Employment	
	Access to Open Space	
	<b>A</b>	Promotes Passive Attention
Joy	Expands Choice	
	Level of Effort	
		Separation from Traffic
SAFETY	Intersectios & Exposure to Vehicles	
	Traffic Speed	
	Perceived Safety	

#### **SCREEN**

FEASIBILITY / IMPLEMENTATION	Order of Magnitude Capital Cost	
	Permitting & Coordination	
	Operations & Maintenance	
	Opportunities for Funding	



## **Preliminary Evaluation Summary**



## SANTA CLARA

Αl	R	PO	R1	

## SAN JOSÉ

EQUITY	
PROJECT COMPATIBILITY	
COMMUNITY DESIRED PROJECT	
SUSTAINABLE MOBILITY	
ACCESS	
JOY	
SAFETY	

WIZARD	TRACKWAY	SHORTLINER
	***	
		***
		***
***		***
	***	

TRACKWAY	SHORTLINER
	***
	***
	***
	***
	TRACKWAY

WIZARD	TRACKWAY	SHORTLINER
	***	
***	***	***
***		
		***
***		***
		***
	***	



### What We've Learned So Far

Design solutions to meet community preferences

Make an on-street bikeway feel like a trail

- Passive attention
- Convenience
- Dedicated Space
- Nature



## How do you make an on-street bikeway feel like a trail?



1-WAY SIDEPATH



**Indianapolis Cultural Trail** 



## **Community Voice**

How have we done making this subject accessible and relatable to the community?

What is your biggest challenge being part of a large consultant team?

What have you heard from the community about their needs for biking?



Jacky in community!



#### **MAURICIO HERNANDEZ**

Senior Planning Associate
Alta Planning + Design
mauriciohernandez@altago.com

#### **ELLIOT GOODRICH**

Associate Transportation Planner
Caltrans Bay Area
elliot.goodrich@dot.ca.gov

thank you!

questions?

#### LAUREN LEDBETTER

Senior Transportation Planner
VTA
lauren.ledbetter@vta.org

JACQUELINE FRANCO

Co-founder and Owner

META LLC

francojacky@gmail.com



## THANK YOU!

11<sup>th</sup> Annual Silicon Valley Bike Summit Aug 12 & 13, 2021